









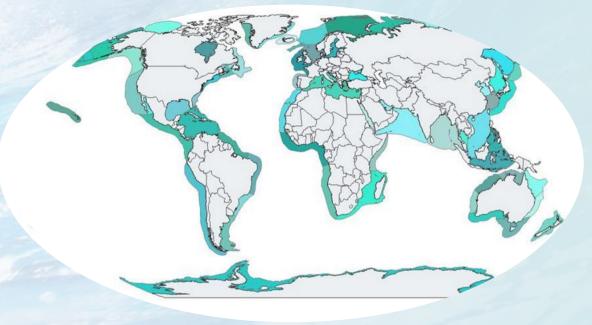


14 LIFE BELOW WATER

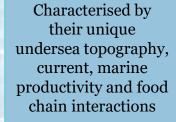




What are LME's?



Relatively large areas of ocean space





Harbor biodiversity, provide important ecosystem services and tangible benefits



Transboundary in nature



Provide direct services approaching US\$ 3 trillion annually

















14 LIFE BELOW WATER



















GEF LME:LEARN Components

- 1. Global and regional network of partners
- 2. Synthesis and incorporation of knowledge
- 3. Capacity and partnership building
- 4. Communication, dissemination and outreach



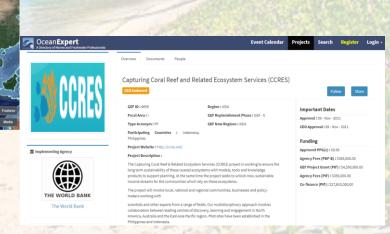




Marine website, LME Hub and Marine Project Database
Outputs



www.lmehub.net



www.oceanexpert.net/project





Regional Training and Project Twinning Exchanges

Outputs

Training

- Priority Regional training (Sept 2018 Jan 2019)
 - o Governance
 - o Economic Valuation
 - Marine Spatial Planning in Transboundary Settings

Twinning

- o Encourage trilateral process (Mexico, USA, Cuba)- Dec 2017
- ICM data sharing in West Africa- Feb 2018
- Grenada R2R and Sister Sanctuary Network- Prep stage









Regional Networks and Inter-Project Collaboration Opportunities

Outputs

Networks

- o 3 Regional Networks (Africa, LAC, Asia-Pacific)
- o 149 members and growing strong!
- Online virtual platform (Slack)
- o 1 of 6 Lightning Chats completed

ICO's

- CERMES and Caribbean States (Governance performance)
- **CLME+ and PEMSEA (Private sector)**
- Western Sydney University and Bay of Bengal (Governance)
- o Coral Triangle Initiative (Sustainable marine tourism)









Toolkits (Governance and Ecosystem-Based Management)

Outputs

- Governance
- LME Strategic Approach
- LME Project Cycle
- Marine Spatial Planning
- Environmental Economics
- LME Scorecard
- Stakeholder Participation
- o PDF and online interactive























14 LIFE BELOW WATER



