

### 2<sup>nd</sup> Targeted Workshop for Asia and the Pacific

Transforming Good Practices from Demonstration Projects into Scaled-Up Investments and Financing

## Scaling up Investments in Integrated Coastal Management in the Seas of East Asia

Nancy Bermas-Atrigenio PEMSEA Resource Facility














IW: LEARN Regional Workshop Manila, The Philippines 10 – 12 March 2014

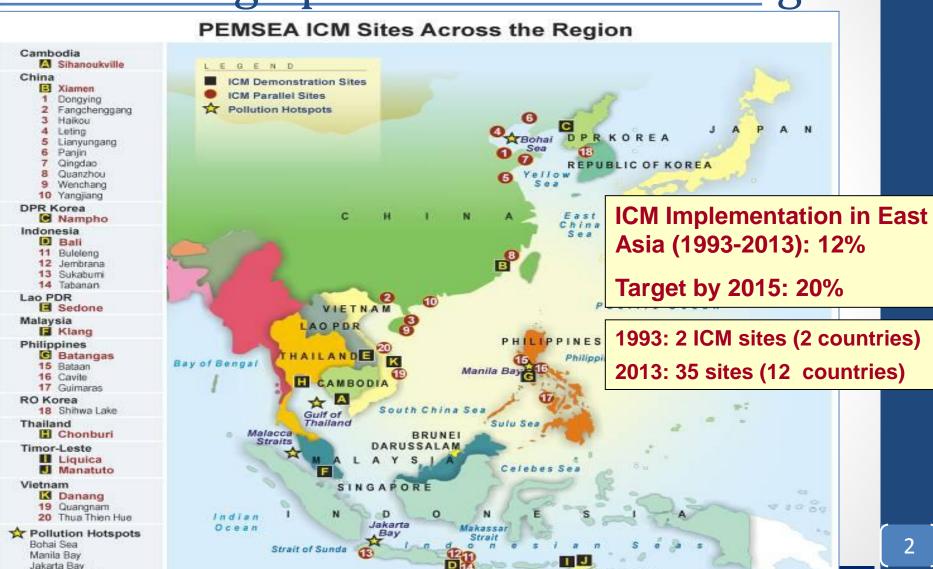
# Sustainable Development Strategy for the Seas of East Asia (SDS-SEA)

- A product of joint efforts of PEMSEA participating countries and other stakeholders
- A regional declaration of high level commitments to implement a shared vision, strategies and common objectives for sustainable development



- Adopted by 14 countries (12 in 2003 and 2 in 2006)
- 6 strategies and 227 action programs
- Implementation through the ICM framework and process
- Principles, objectives and actions enshrined in global and regional agreements including UNCLOS, Agenda 21, WSSD, MDG, Rio + 20

## ICM Scaling up in the East Asian Region

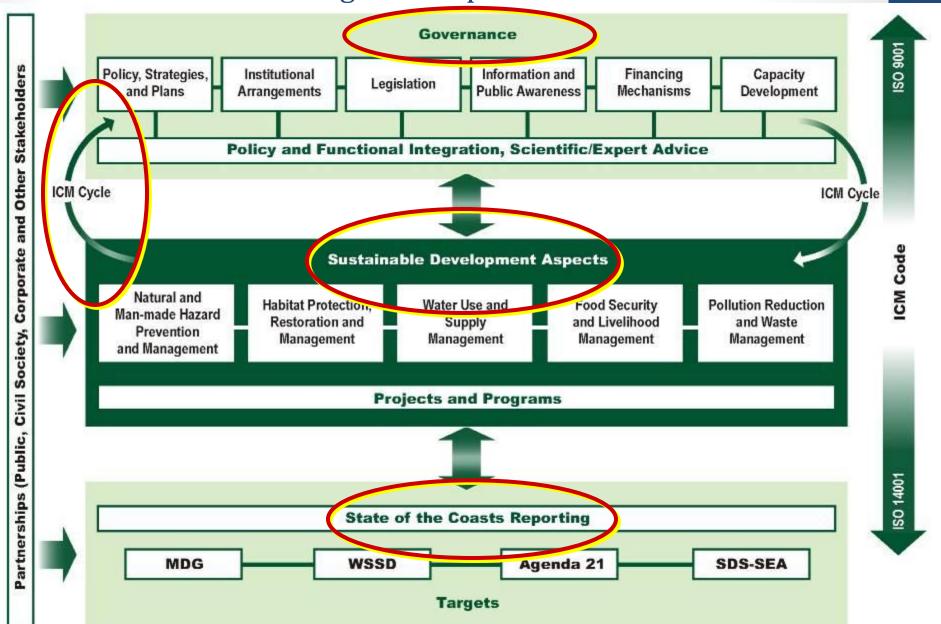


TIMOR-LESTE

Gulf of Thailand

Malacca Straits

# Framework for Sustainable Development of Coastal Areas through ICM Implementation



# ICM Program Development and Implementation Cycle

### PREPARING

- Project management mechanism
- Workplan and budget
- Human and financial resource arrangements
- Stakeholder identification and preliminary consultation
- Training of core project staff
- Project monitoring program
- Assess requirements for ICM Code
- Assess requirements for State of the Coast (SOC)

### INITIATING

- SOC baseline
- Issues identification and prioritization
  - biodiversity/habitat protection
  - land- and sea-based pollution/waste
  - climate change/hazard
  - · fisheries/food security
  - · water use and supply
- Initial risk assessment
- Integrated information management system
- Public awareness
- Stakeholder consensus building/ communication plan preparation
- Coastal strategy
- Capacity development

#### DEVELOPING

- Policy and institutional arrangements
- Refined risk assessment
- Coastal Strategy Implementation Plan
- Issue-specific and area-specific action plans
  - natural and manmade hazard prevention and management
  - habitat protection, restoration and management
  - · water use and supply management
  - food security and livelihood management
  - pollution reduction and waste management
- Sustainable financing mechanisms/ investment options
- Integrated environmental monitoring
- Stakeholder participation/ communication plan implementation

#### **New Cycle Starts**



- Review institutional setup
- Program monitoring and evaluation
- Revision of strategies and action plans
- Scaling up strategy
- Planning for next program cycle
  - Updating SOC
  - Targeting ICM Recognition/ Certification

### ADOPTING

- Organizational and legal mechanisms
- Coastal policy, strategy and 3-5 year action plans
- Funding mechanisms

#### IMPLEMENTING


- Coordinating and program management mechanisms
- Environmental monitoring program
- 3-5 year action plans


## Strategic Approach to ICM Scaling up











Regional Strategy and Implementation Plan

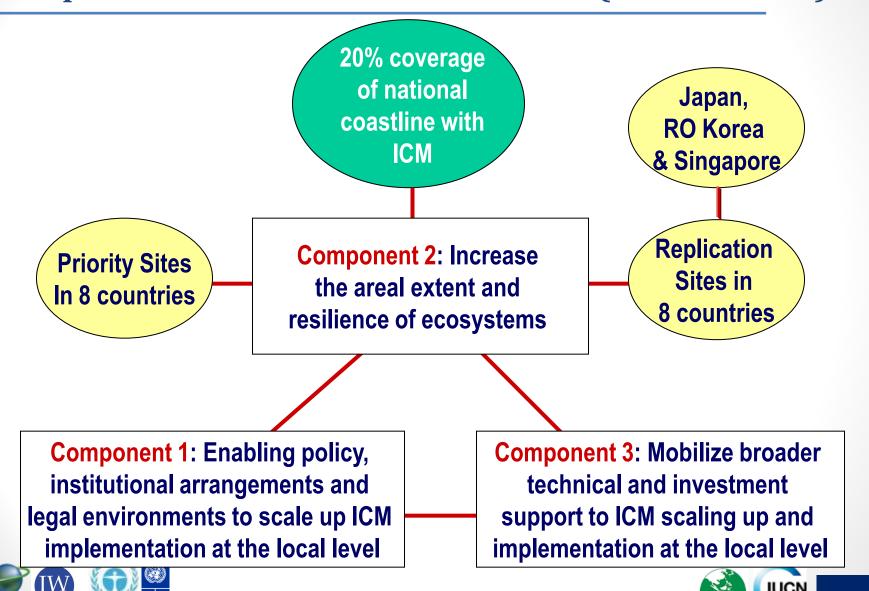
National SDS-SEA Implementation Plan/National ICM Program

**Coastal Strategy and Implementation Plan** 

- Priority locations and priority issues
- State of the Coasts reporting
- Good practices
- Local government networking



# GEF/UNDP/PEMSEA Project on Scaling up the Implementation of the SDS-SEA (2014-2018)



## ICM Implementation in the Philippines


Country ICM Implementation Coverage	Length of Coastline (km)
Batangas Province	492
Guimaras	409
Manila Bay (Bataan, Cavite, Pampanga, Bulacan, NCR)	395.5
Tayabas Bay (Quezon)	305.7
Macajalar Bay	176
Camiguin	55
Ilocos Coast	596
Palawan	1,921
Boracay Island	7
TOTAL	4,357.2

ICRMP Sites	Length of Coastline (km)
Region 2 – Cagayan	1,057
Region 3 – Zambales	272
Region 4B – Romblon	384
Region 5 – Masbate	781
Region 7 – Cebu	868
Region 7 – Siquijor	86
Region 11 – Davao Oriental	460
TOTAL	3,908

- To date, 8,265.2 kms. of coastlines have been covered by Integrated Coastal Management (ICM) Program comprising 22.78% out of the Philippine's total coastlines.
- National ICM Program (2012-2016) adopted.
- ICM activities implemented in 479 out of 822 coastal localities.
- 193 coastal towns/cities has achieved basic benchmarks for coastal resource management.

## Mainstreaming of Plans at the Local Level













## State of the Coasts Reporting

Reporting system to assess the progress and impacts of ICM implementation by local governments using 35 indicators.

#### State of the Coasts reports published:

- Philippines (2 sites)
- RO Korea (1 site)


#### State of the Coasts reports drafted/initiated:

- Cambodia (1 site)
- China (2 sites)
- Indonesia (2 sites)
- Lao PDR (1 river basin)
- Philippines (3 sites)
- Thailand (1 site)
- Timor Leste (2 sites)
- Vietnam (1 site)



ustainable financing mechanisms

Level of preparedness for disasters Degree of sumenability to disasters



Trend " (1990-2007)



of Guimaras Province

0

0





### Knowledge Transfer and Dissemination of Good Practices























## **Enabling Capacities**

- Fostering improved awareness, understanding and management and technical skills in ICM implementation
  - ICM Training and specialized training
  - Study Tours and Leadership Forums
  - ICM Task Forces, ICM Learning Centers and Networks and Areas of Excellence
  - PEMSEA Network of Local Governments









## Networking of Local Governments

- A self-sustaining network of local governments implementing ICM
- PNLG Secretariat established and being hosted by Xiamen Municipal Government (China)
- PNLG Executive Committee established
- A non-country partner of the East Asian Seas Partnership Council
- PNLG Charter and Code of Conduct adopted
- 5-year PNLG Strategic Action (SAP) Plan and Dongying Declaration to implement the SAP adopted
- Reporting mechanism for implementation of SAP and Dongying Declaration established
- Currently has 35 member local governments and 2 associate members across the East Asian Region
- Has conducted 12 Annual Forums since 2001







## East Asian Seas Congress

- ONE OF THE FOUR MAJOR OPERATING MECHANISMS OF PEMSEA: A reporting, partnership building and planning mechanism for the development of the East Asian Seas region
- PREMIER INTERNATIONAL CONFERENCE: Focusing on coastal and ocean development and governance in the East Asian Seas region
- INTELLECTUAL MARKETPLACE: Region-wide platform for dialogue, knowledge exchange, capacity building
- PARTNERSHIP HUB: Venue for strategic action and cooperation





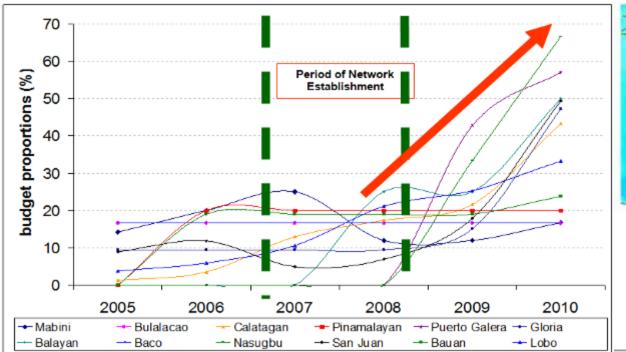




# Financing Local Government's ICM Programs

- Regular government budget
- Private sector (through joint efforts)
- International organizations and donor support
- Revenues from fees, permits, licences

Increased Budgetary Allocation for CRM Initiatives in majority of the Network-member Municipalities





# Private Sector Participation in Batangas Province, Philippines

- Batangas Coastal Resources Management Foundation
- First Gen Incorporated
- Malampaya Foundation
  - Artificial reef monitoring
  - Mangrove rehabilitation
  - Waste management
  - Marine protected area management
  - Biodiversity conservation in Verde Island Passage
  - Disaster preparedness and response
  - Capacity building (waste management, law enforcement













# Private Sector Support in Bataan Province, Philippines

#### **BCCF Member Companies**



























## Bataan Coastal Care Foundation, Inc.


The BCCFI aims to act as a catalyst and provide counterpart funding for the Bataan ICM Program to:

- build better coastal governance
- promote partnerships in environmental management, increase awareness, and promote community participation in coastal resources management.



## Financing Coastal Resource Protection

- User Fees enactment of Municipal Ordinance imposing conservation fee to divers, picknickers, etc. to finance conservation and environmental protection activities in Mabini and Tingloy, Batangas
- PhP 225,000 in 2003 to 2.5 million in 2007



#### Beneath the surface, DIVERS CARE.

For every P100 dive pass sold, divers help conserve the shared marine resources of Mabini and Tingloy. Support the Conservation Fee and provide a future for the delicate reef ecosystem.

Conservation fees or Divers fees also being implemented in the municipality of Bauan and Batangas City and for implementation in the Municipalities of San Juan and Calatagan

